

Safety Moment



Lee Vining Relicensing TWG Team

SCE Team

Matthew Woodhall

Project Manager

Martin Ostendorf

Senior Manager

Audry Williams

Senior Archeologist, Cultural/Tribal TWG Lead

Seth Carr

Operations Manager

Consultant Team

Finlay Anderson

Project Manager

Shannon Luoma

Deputy PM

Kelly Larimer

Project Director

Carissa Shoemaker

TWG Coordinator

Cultural and Tribal Support

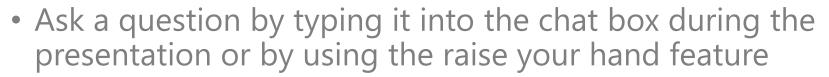
Lynn Compas Shelly Davis-King

Agenda

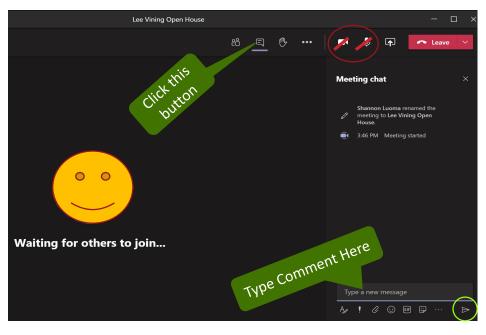
- Welcome & Introductions
 - Safety Moment
 - Introductions
 - Meeting guidelines
- TWG Purpose & Objectives
 - Review materials
 - FERC NEPA process overview
 - Integration with the National Historic Preservation Act
 - FERC's 7 Study Plan Criteria
- Discussion of Resource Management Objectives/Public Interest Considerations
 - Desired future conditions
 - Data gaps
 - Potential study requests
- Schedule, Next Steps, Action Items
- Final Questions

Meeting Tips and Guidelines

- Please wait to be called on and then unmute your line
 - Introduce yourself (name and affiliation) prior to speaking
- Listen and respect each other
- Stay on topic





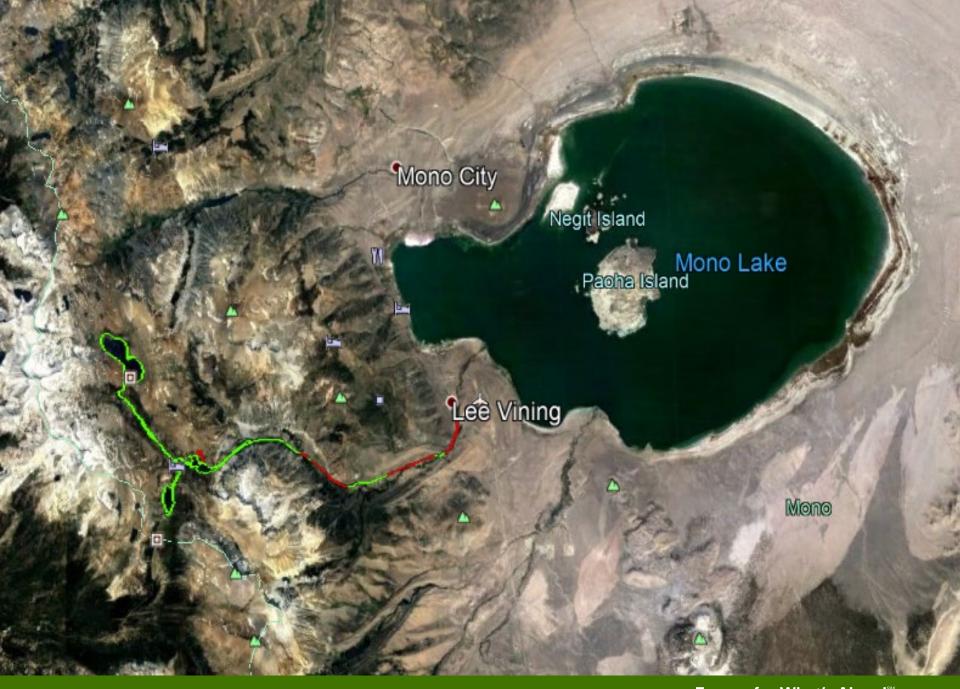


Confidential/Sensitive Information Disclaimer

- We are aware that sensitive issues may be discussed during this meeting, TWGs are open to a variety of people but this is a safe place to share
- If there is additional information that you'd rather not discuss here, please contact
 - Shelly Davis-King <u>shellydk@frontiernet.net</u> or
 - Audry Williams <u>audry.williams@sce.com</u>

LEE VINING HYDROELECTRIC PROJECT REFRESHER





Lee Vining Hydroelectric Project

- Federal Energy Regulatory Commission (FERC) License
 - FERC Project No. 1388
 - Issued February 1997
 - 30 year license term
 - Expires January 31, 2027
- Key Outcomes from Previous Relicensing



- Established minimum release flows with Project operations (i.e., generation) while protecting aquatic resources
- Conducted focused studies/evaluation on key resource topics
- Established resource protection measures

Lee Vining Hydroelectric Project

- Located in the eastern slope of the Sierra Nevada primarily on Inyo National Forest lands about 9 miles upstream of Lee Vining, CA
- Situated on Lee Vining Creek, in Mono County
- The Project maintains 3 reservoirs and 4 dams:
 - Saddlebag Dam and Lake
 - Tioga Dam, Auxiliary Dam, and Lake
 - Rhinedollar Dam and Ellery Lake



Aerial Overview of Lee Vining Project Area

Project Facilities

- Saddlebag Dam and Lake
 - Headwaters of Lee Vining Creek
 - 297-acre reservoir
- Tioga Dams and Lake
 - Headwaters of Glacier Creek
 - 2 dams: Main and Auxiliary
 - 73-acre reservoir
- Rhinedollar Dam and Ellery Lake
 - Tioga and Saddlebag drain into here
 - 61-acre reservoir
- Poole powerhouse
 - 11.25 megawatts
- Flowline and penstock connect in Ellery Lake and Poole Powerhouse

See the project description sheet for more details



SCE RELICENSING PROCESS

TWG Materials Provided via Email and Website

- Email
 - Agenda and Homework
 - FERC Scoping Overview Memo
 - Draft Nov 2020 Initial TWG Meeting Notes
 - Study Plan Template
- Website
 - TWG Charter Document
 - Select parts of PAD
 - PAD References List
 - Comprehensive Management Plans List
 - FERC NEPA overview
 - FERC Study Criteria

Goal of Study Plans

- Issuance of a new license is a major "federal action"
- Therefore, FERC will need to go through a NEPA process to make sure that the action is:
 - Consistent with federal laws
 - Federal Power Act
 - National Historic Preservation Act
 - Clean Water Act
 - Endangered Species Act
 - Consistent with current resource management objectives
 - In the public interest

FERC has criteria for study identification

- 1. Goals and Objectives
- Relevant Resource
 Management Goals and Public Interest considerations
- 3. Existing Information
- 4. Project Nexus
- 5. Proposed Methodology
- 6. Level of effort and Cost



A GUIDE TO UNDERSTANDING AND APPLYING THE INTEGRATED LICENSING PROCESS STUDY CRITERIA

> Federal Energy Regulatory Commission Office of Energy Projects

> > March 2012

Stakeholder "Homework": Discussion of Resource Management Objectives

- Desired Future Conditions
- Data Gaps
- Potential Study Requests
 - -Study Area
 - Project Nexus
 - Goals and Objectives

Due date for Study Plan Requests - February 5, 2021

Questions?

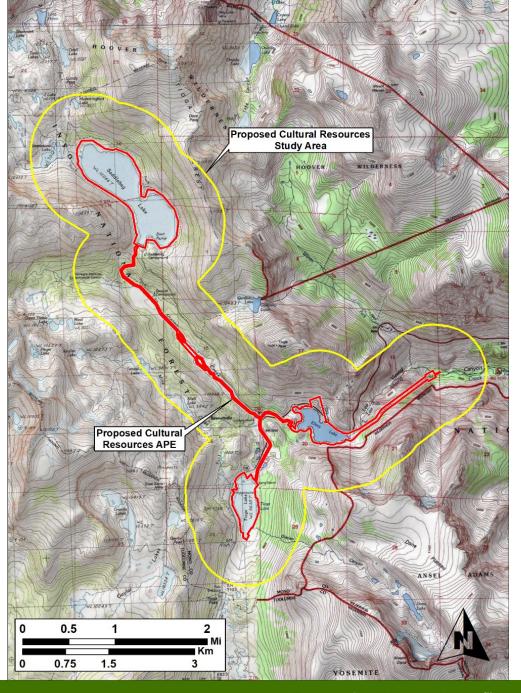
Cultural and Tribal Resources

- TWG Lead
 - Audry Williams, SCE Senior Archeologist



Cultural Resources

Proposed Study Area and APE




Cultural Resources

- Cultural Resource
 - A cultural resource can be a building, structure, object, site, or district, usually more than 50 years of age
- Tribal Resource
 - A Tribal resource may include tribal cultural or economic interests, can be a cultural resource, and may also include plants, animals, geological/geographic features, and more

Cultural Resources

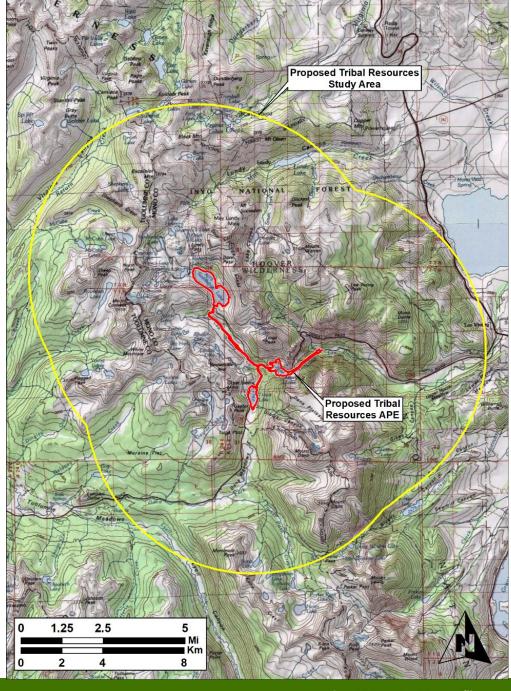
Existing Environment

- Data Sources SCE's Subscription to California Historical Resources Information Center, USFS Data, Previous Studies, SCE Historical Documents
- 19 previous studies
- 25 previously recorded built environment resources
 - Triple Cottage National Register eligible
- 5 previously recorded archaeological resources



Tribal Resources

Proposed
Study Area
and APE



Tribal Resources

Existing Environment

- Data Sources accessible libraries, online webpages, and Native American Heritage Commission
- Multiple Tribal Groups have an interest in the Project (Northern Paiute, Owens Valley Paiute, Western Shoshone, Southern Miwok, Central Me-Wuk, Hungalelti Washo, Western Mono)
- Kutzadikaa Paiute/Mono Lake are the principal tribal group
- No federal trust tribal lands in Project
- No baseline ethnographic investigation of Project; ethnography from 1960s

Tribal Resources

Existing Environment

- Numerous trails in area, camps, medicine and food gathering locales
- Broad territory of tribal people to include Walker Lake and Yosemite Valley

No interviews or meetings have yet been

scheduled with Tribes





Cultural and Tribal Resources

Known Data Gaps

- No recent archaeological survey of most of the project area
- No recent ethnographic study of the project area

Cultural and Tribal Resources Preliminary Relicensing Topics

- Compliance with the National Historic Preservation Act
- Contact Tribes and interested parties

Identification of location and types of cultural

resources, tribal resources, and historic properties in Project area



Projectile Points

Cultural and Tribal Resources

- Questions
- Do you have information you want to share with us?

- Proposed next TWG dates:
 - -TWG 2: February 24
 - -TWG 3: March 31

Stakeholder "Homework": Discussion of Resource Management Objectives

- Desired Future Conditions
- Data Gaps
- Potential Study Requests
 - -Study Area
 - Project Nexus
 - Goals and Objectives

Due date for Study Plan Requests - February 5, 2021

RELICENSING SCHEDULE OVERVIEW

Relicensing Process Schedule (subject to change depending on relicensing process)

Date	Activity	
August 2, 2021	SCE Files Notice of Intent/Pre-Application Document (NOI/PAD)	
September 2021	FERC initiates Tribal consultation	
September – October 2021	If ILP: FERC issues Notice of Commencement and Scoping Document 1 (SD1) and hosts scoping meeting/site visit If TLP: FERC approves use of TLP	
October 2021	Public Meeting to discuss PAD and NOI	
October/November 2021	Stakeholders file comments on NOI/PAD and request studies	
November 13, 2021	SCE files proposed Study Plans	
January 2022	SCE hosts Study Plan Meeting	
April 2022	Revise Study Plans as appropriate	
Spring/Summer 2022-2023	Conduct field studies	
September 3, 2024	SCE Files Draft License Application	
January 31, 2025	SCE Files Final License Application	

Tentative TWG 2 & 3 Meeting Schedule

Date		Activity
Week of February 22, 2021	Monday, Feb 22	Water Resources TWG 2
	Wednesday AM, Feb 24	Terrestrial and Botanical TWG 2
	Wednesday PM, Feb 24	Cultural and Tribal TWG 2
	Thursday, Feb 25	Recreation and Land Use TWG 2
Week of March 29, 2021	Monday, Mar 29	Water Resources TWG 3
	Wednesday AM, Mar 31	Terrestrial and Botanical TWG 3
	Wednesday PM, Mar 31	Cultural and Tribal TWG 3
	Thursday, Apr 1	Recreation and Land Use TWG 3

Due date for Study Plan Requests - February 5, 2021

How to Stay Involved

- Check the Project website for updates/news at www.sce.com/leevining
- Sign-up to receive Project-related emails through the Contact Registration Form/Project Questionnaire on the Project website
- Participate in an ongoing TWG
- Sign up for FERC's for e-subscription (docket number "P-1388") at www.ferc.gov
- Email Carissa Shoemaker <u>carissa.shoemaker@erm.com</u>,
 Shelly Davis-King, or Audry Williams with questions





Thank you!